

Sponsors & Partners



Title Sponsor



aramex

Supporting Sponsor



























The Event – Updates

https://dubaitomuscatrace.com/race-documents/

Classes: IRC Class(es), Modern Classic, Double Handed, Multihulls

Inspections: (Cat3+Liferaft): Wed 21st & Thurs 22nd - booking system online

Start Saturday 24th Feb: Customs & Immigration and final race briefing, Starting Ceremony

Start Line: Saturday 24th Feb 2023 13:00 off DOSC. 'In-Port' circuit. Spectator boats welcome

Race Time Limit: 116 hours after start at Marina Bandar Al Rowdha



Principal Race Officer: Simon James 3 times D2M race officer World Sailing IRO, NJ, IRC Rule Authority Asian Games, Phuket Kings Cup, China Cup Royal Langkawi Regatta World Sailing Offshore and Oceanic Committee World Sailing Regional Games Sub Committee

Rules Officer: Roger Wilson
IRO and RYA NJ and RORC RO from 2006-13
Field of Play Manager for UK Olympic test event
RO for Blind, Cadet, IFDS and 2 Laser World Champs
Experienced IJ Member and PC Chair



Races & Race Course

Main Race

- 360 miles from Dubai to Muscat within 5 days
- New Virtual Gate Lines
- New On-line Notice-board system

Sprint to the Corner

Finish line at the Gap (and projected)

Restart Race

- If retired at the corner, restart in the morning for the 'indefatigable' prize.
- We want boats to make it to Muscat

Return Race

Return Event will be discussed separately.



2022 YB tracker & courses sailed

Official Notice Board

New On-line Official Notice-Board

- Notices to competitors will be posted online on the official notice board at https://www.racingrulesofsailing.org/documen ts/8084/event
- QR Codes are listed in the SI.

In addition, notices and amendments may be promulgated via the following ways:

- (a) On the notice board and at Marina Bandar Al Rowdha from 26 February until 20:00 on 29 February.
- (b) Posted on the official website. https://dubaitomuscatrace.com
- (c) Posted to the official WhatsApp Group for registered skippers.



Dubai To Muscat Race 2024

Regatta officials are using a web-based program to assist with the management of this regatta. It provides lot electronic torms for such actions as scoring inquiries, protests, equipment substitutions, etc. In Air in provides electronic communication with competitors if competitors have provided an email andor telephone number accepting SMC. Competitors will be onlified electronically of protest time initials, confirmation of a protest filing, scheduled hearing times, etc. This electronic system allows competitors to move freely about the event and remain in contact with relevant officials. And all competitors have electronic access to the scoring inquiries, jury

Notice: This electronic notice board is the Official Notice Board (ONB) for this regatta



Submit Request for Hearing

Cubmit Cooring Inquire

NOTICE: When submitting a protest, request or report, the procedure (as set forth in the Racing Rules of Sailing and the Sailing Instructions) remains unchanged.





Official Notice Board Hearing Schedule





Hearing Decisions

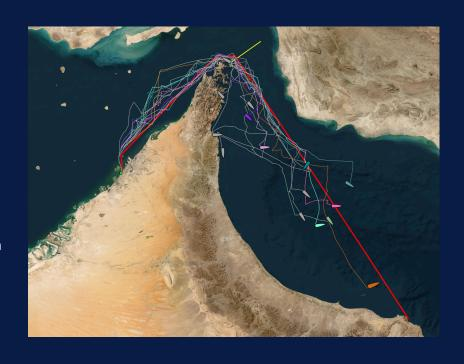
Scoring Inquiries

The jury and parties reserve the right to limit public access to certain decisions.

Position Reporting

Where possible and at the discretion of the Skipper, the Race Committee requests that boats attempt to report their GPS position by SMS to +971 521640014 between 12:00 and 13:00 commencing Sunday 25 February.

- Boats are advised to contact UKMTO Dubai at their discretion on a daily basis with an update on progress, UKMTO watch keeper on: +442392 222060 (preferred number) or watchkeepers@ukmto.org, manned 24 hours daily.
- Boats are also advised to call the Royal Navy of Oman (Callsign: Alpha 4 November) at Goat's Island on Channel 16 when within 5 nautical miles of Goat Island.
- For emergency purposes boats may contact the Race Officer local number +971 521640014 or DOSC on +9714 394 1669.



Obstructions & Exclusion Zones

Obstructions

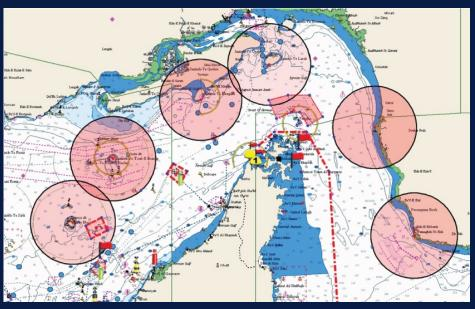
All charted National Exclusion Zones are obstructions. Exclusion zones shall include all cardinal and lateral navigation marks identifying the exclusion zone, or in their obvious absence, their charted position, and includes the area inside the rhumb line between these marks.

Oil Rigs

Restricted areas surrounding drilling platforms and any oil rigs.

Iranian Terretory

Any area within 15 nautical miles of Iranian Territory including disputed islands, mainlands and any other Territories.

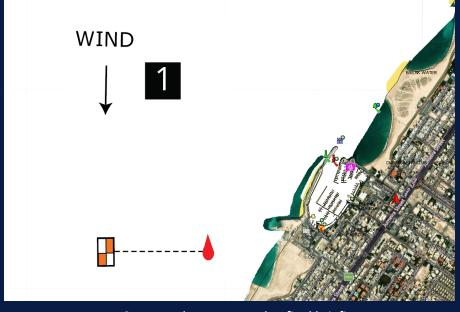


This picture shows areas out of bounds and is for Illustration only and NOT for Navigation

The Start/Inshore Course

Inshore Course.

A short inshore course may be organized after the start offshore DOSC. Final inshore course details will be presented in the Final Skippers Briefing on Saturday.



Course to be announced at final briefing

Palm Deira Marks

Palm Deira Marks

- These marks may be out of date or labelled incorrectly on some charts.
- PDZ 2, PDW3 and PDN5 have recently been surveyed and should be in the published locations.
 - For the purposes of the race there is no exclusion zone and you may obviously either side of PDN5.

Isolated Danger Zone

Please be aware of the isolated danger/shallow area shown. This mark may be missing.

Palm Deira Island should be regarded as an obstruction



Goat's Island

Goat's Island

Boats are advised to call the Royal Navy of Oman.

(Callsign: Alpha 4 November) at Goat's Island on Channel 16 when within 5 nautical miles of the Island.



Goat Island Location

TSS – Straits of Hormuz

<u>Traffic Seperation Scheme (TSS)</u>
<u>Appendix TS, Version 2, Section B applies to the TSS</u>
Strait of Hormuz . Also see SI 2.5

- Rules applies to traffic separation schemes and does not relieve any vessel of her obligation under any other rule.
- Includes: Rules for direction of travel, how to cross, keeping clear of separation zones, caution when approaching zones etc.......
- A vessel of less than 20 meters in length or a sailing vessel shall not impede the safe passage of a power-driven vessel following a traffic lane.



Location of gates

Gate at the top.

Now relocated between Ra's Shuraytah and the Western entrance to Straits of Hormuz TSS

Sprint to the Corner

- Finish line at the Gap (and projected)
- Prize awarded for 1st Boat



Location of gates

Gate at the top.

- Now 3 virtual gates.
- All boats shall be responsible for recording a GPS time-stamped (e.g. photographic) record of when and where they crossed each intermediate Gate crossing times, for evidence in the event of timing disputes or equipment failure/loss. Such crossing times will be collected via the tracking system.



Tier Scoring System

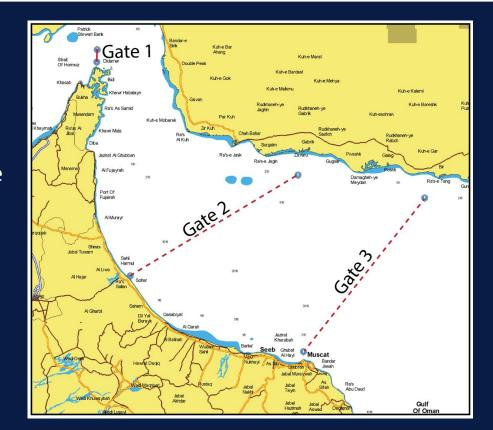
- ➤ 1. Boats that do not finish within the time limit shall be finished at the last gate they passed through under sail before the time limit expired. Once a boat starts their engine the previous gate is deemed as their finishing gate.
- 2. A boat that finishes the complete course within the time limit shall not be placed below one that does not, and no boat shall be placed higher than a boat finishing at gate beyond the one at which she finishes.



Tier Scoring System

Tier Scoring System

3. In the event that a boat becalmed starts its engine in order to make progress, the time and position of that event shall be noted for possible future declaration. A boat that uses its engine to make progress shall be deemed as having finished at the last gate she passed through under sail, even if she then continues to sail the rest of the course.



Shortening Course

Shortening Course

- The Race Committee may shorten a course at any virtual gate line specified in the course description. Boats shall finish by crossing the virtual gate line as described in course diagrams, from the direction of the previous gate, last mark or island. Where possible, the Race Committee may announce this to all competitors by issuing a SMS/WhatsApp broadcast group message to all competitors on their registered numbers.
- ➤ The shortened course may be signaled after the first boat has crossed the finish line. This changes rule 32.2.



Reduced Visibility)

Appendix RV (Reduced Visability)

- Except when otherwise stated in the Sailing Instructions, the rules of RRS Part 2 shall not apply between the times of sunset and sunrise as stated in the Sailing Instructions and shall be replaced with RRS Appendix RV or by Government right-ofway rules.
- For the purposes of this event the time of sunset shall be considered 18:30 and the time of sunrise 06:30.
- A boat may take a time penalty as specified in the Sailing Instructions when she may have broken this rule while racing. (See NoR 13.1)
- A scoring penalty of one hour added to the boats elapsed time applies



What if we temporarily stop

TEMPORARY DISCONTINUANCE OF RACING

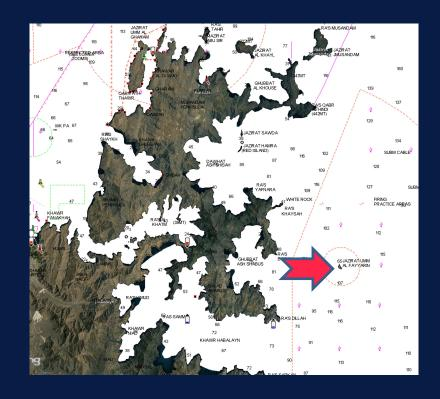
- If a boat temporarily stops racing, they shall immediately inform the Race Committee explaining the circumstances and their plan by telephone (+971 521640014), text message (+971 521640014) or email (d2m@doscuae.com).
- If a boat makes fast in order to take shelter or in an emergency, the crew may temporarily leave the boat to handle her moorings. If she uses her engine for propulsion she shall, on rejoining the race, return to the spot where she began to use her engine, turn off her engine and continue to race from that spot. She shall report the circumstances on her Declaration Form.
- A boat that is secured in harbour may receive any assistance necessary to effect repairs. This changes RRS 41.



Dangers - Jazirat Umum

Unlit Island

Located Offshore 26° 10 .7'N & 056° 32.8' E



Destination in Muscat



- > Approach can be from any direction
- Watch out for islands
- Watch out for large vessels
- Watch out for pots and nets
- Be prepared for light, fickle winds and a wait

JUZOR AD DAYMANYAT

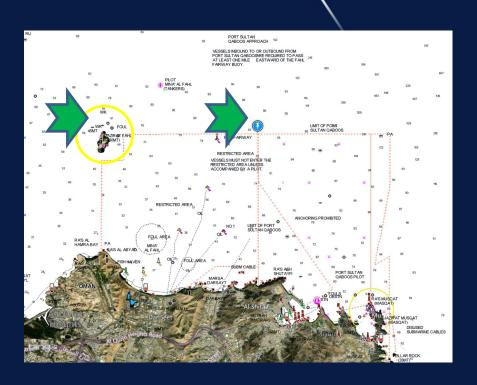


The Area Surrounding these Islands is a Nature Reserve.

Vessels are strictly prohibited without a permit.

They should not be approached withing 2000m

Qaboos Port Restrictions

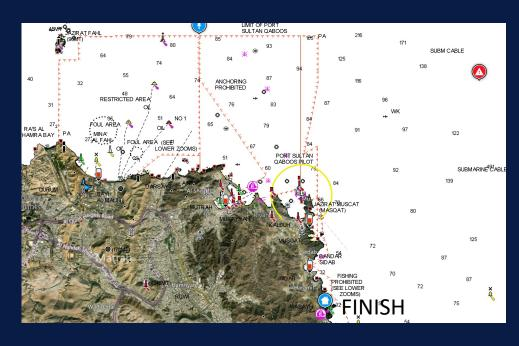


- Jazirat Fahl23 40.89N 58 30.05E Pass to Starboard
- Port Sultan Qaboos Waypoint23 41.01N 58 33.37 Pass to Starboard
- Watch out for Pilot large vessels

Significant Change to Positions

Announcements

In the event of any significant change to these approximate positions or any other issues, including mark descriptions affecting the finish they may be reported to all competitors on the on-line noticeboard and by SMS message/WhatsApp.



Coming to Finish – Reporting

Reporting

Boats are requested to report to the race team to check the finishing line position and berthing arrangements by mobile phone or VHF channel 08 at least one hour before arriving at the finish and before passing position 23° 40′ N & 058° 40′ E

AND to keep their mobile turned on from then until they have berthed.

> This position is not a mark of the course and may be left on either side.



Finish Line – Transit Line Finish Outside the island

Finish Line

- Bearing of 050° Fron Blue Flag Displayed
 Outside the Race Office
 23 35.019N 58 36.348E
- ODM will be an Orange Inflatable buoy Showing QFL approximated 0.4mn from Race Office.
 - If the ODM is missing, boats shall cross the line within 0.4nm of the Race Office.



Finish Line – Night Lights

Finish Line

At night the line should be indicated by orange (high) and blue (low) flashing lights.



- This will be confirmed when boats report to the race team as required by SI 12.2.
- Boats shall take care to avoid Cat Island located close to and slightly inshore of the finish line and the shallow rocks surrounding the base of the island.



Arriving in Oman

Oman Immigration

- Oman E-Visa is required prior to race start
- Immigration will take passports away to Port Sultan Qaboos for 6-12 hours
 - Can stamp 'in' or 'in&out' for immediate departure
 - Can stamp out in later process
- You CANNOT stop&go without stamping passport
- Customs may inspect boat



Finishing and Signing off

When you finish

- Boats finishing at night are requested to illuminate their sail number as they finish.
- All skippers shall, as soon as practicable after finishing, signal the race committee by SMS text on +971 521640014 with their boat name and finishing date and time to the nearest second.
 - The text message shall read as follows: [Boat Name] [date] [hour] [minute] [second]

(e.g. Silver Spray 11 March 02 23 48).



Finish Declaration

When you finish

Boats shall complete a Race Finish
 Declaration within 2 hours of finishing or by
 8am if it finishes between 4pm and 6am.

2		2
Table a Group and Company	DUBAL OFFSHORE SAILING CLUB	aramex
THE ARAME	K DUBAI to MUSCAT OFFSHOR 30th Edition	RE SAILING RAC
Saturday 4	th February – Thursday 9th February	ary 2023
Saturday 4	Official Declaration Sheet	11 y 2020
Please check all appropriate b	oxes below and provide additional information	on on the back page:
Boat Name:	Sail Number:	
Skipper/Owner:		
USE OF ENGINE [NP]		
Did the boat use its engine (Se	e rule 2.7) YES. NO	
Please provide details of use in	ncluding engine hours and details of use and	circumstances.
	Signed	
RESTART AFTER SEEKING RE		
Did you seek Refuge (State loc	ation). Yes. No	
	Start" Position. Yes. No	
If Yes to the above, please give	e details of Restart Position and Declared Res	start Time:
Lat/Long Position:		
Restart Time:		
SAFETY		
Was your boat was involved in	a 'safety related incident' No. Yes	3
Please describe the incident		
Did you boat have a man-overl	poard No Yes Please describe the inc	ident on the back page
Please describe the incident		

Conflict Resolution

Requests for Hearings & Arbitration – Appendix T

- Arbitration adds an extra step to the protest resolution process but can eliminate the need for some protest hearings, thus speeding up the process for events in which many protests are expected.
- The post-race penalty for each infringement shall be determined by the Rules Advisor, however rule 44.1(a) applies.
- Requests for hearings shall be lodged no later than 2 hours after berthing at Marina Bandar al Rowdha or or by 8am if it finishes between 4pm and 6am.

	This section for race office use	G REQUEST - Form issued Form received Copied to all parties at	hrs hrs hrs	mins mins mins mins	Protest time limit	his	mins Ref
Section	1 - Essential Inf	ormation					
∆ You m	nust provide the fol	llowing within the tim	ne limit.				
		ef description of what h ow your score has been					y a boat or a
		f time, you can sub before the hearin		ie form	now, but you m	ust provid	de the
Section	2 - Important Ir	nformation					
If you h	ave time, try to	provide this inform	nation	now			
∆ You m	nust provide the fo	llowing before the he	aring b	egins, ot	herwise your hear	ing request	will be invalid
YOU	IR BOAT. (The class and	the name or sail number of	your boot	.)			
		re claiming that a boat of the name or soil number o				our score wo	orse, you must
отн	IER PARTIES. If you a	re claiming that your sc	ore was	made wo	orse by the action of	f a race offic	ial:
Tick	one of Race Con	nmittee, Technical (Committ	ee, 🏢 Pr	otest Committee,	Organisin	g Authority
	nust provide the fol cause the hearing t	llowing information b to be delayed.	efore o	r during	the hearing but d	oing so duri	ing the hearing
	E AND PLACE OF THE r course, etc.)	INCIDENT. Describe w	here an	d when th	e incident occurred	(E.g. date, tim	ne or race number, l
Section	3 – Additional I	Information					
		a boat or boats broke wise your hearing rea					
	ave time, try to	provide the inform	ation	below.	You will be aske	d to provi	de this
INFO	ORMING OTHER BOA	(TS. If you are claiming 'yes', describe how and		oat or boa	ats broke a rule, hav	e you inform	ned them that
Filvacy		ill use the information provided he person completing this form e bound by the Racing Rules o	has agree (Sailing is	d to be boun contract, an			

What About the Weather?

Expect Anything & Everything

5-15kts is the 'normal'

plus: calms, 40 kts, water spouts, huge lightening, torrential rain, cold at night, big tides, large confused waves

